# THE POSSIBILITY OF GCOM-C1/ SGLI FOR CLIMATE CHANGE IMPACTS ANALYSING

Y. Honda\*<sup>a</sup>, M. Moriyama<sup>b</sup>, M. Hori<sup>c</sup>, M. Murakami<sup>c</sup>, A. Ono<sup>c</sup> and K. Kajiwara<sup>a</sup>

 <sup>a</sup>Center for Environmental Remote Sensing (CEReS), Chiba University / JST-SORST 1-33, Yayoi-cho, Inage-ku, Chiba, JAPAN 263-8522; <sup>b</sup>Nagasaki University 1-14, Bunkyo-cho, Nagasaki, JAPAN 852-8521;
 <sup>c</sup>Earth Observation Research Center (EORC), Japan Aerospace Exploration Agency (JAXA) 2-1-1, Sengen, Tsukuba, Ibaraki, JAPAN 305-8505

KEYWORDS: SGLI, GCOM-C, Global Change, Vegetation Index, Biomass

## ABSTRACT:

The Third Assessment Report of the Intergovernmental Panel on Climate Change (IPCC) concluded that many collectiveobservations gave a aspect of a global warming and other changes in the climate system. It is very important to understand thisprocess accurately, and to construct the model by whom an environmental change is accurately forecast. Future earthobservation using satellite data should monitor global climate change, and should contribute to social benefits. Especially, human activities has given the big impacts to earth environment. This is a very complex affair, and nature itself also impacts the clouds, namely the seasonal variations. JAXA (former NASDA) has the plan of the Global Change Observation Mission (GCOM) formonitoring of global environmental change. SGLI (Second Generation GLI) onboard GCOM-C 1 (Climate) satellite, which is one of this mission, is an optical sensor from Near-UV to TIR. SGLI can provide the various high accuracy products of aerosol, cloud information, various biophysical parameters (Biomass, Land Cover, Albedo, NPP, Water Stressed Vegetation, LST, etc.), coastal information (CDOM, SS, PAR, CHL, SST, etc.), and cryospheric information (Albedo, Snow/Ice Cover, NDII, Sea ice type, Snow Grain Size, NDSI, Snow Surface Temperature, etc.). This paper shows the introduction of the unique aspects and characteristics of the next generation satellite sensor, SGLI/GCOM-C, and shows the preliminary research for this sensor.

# 1. INTRODUCTION

For the environment analysis, continuous global observation is necessary. Satellite remote sensing is very useful for this purpose and can provide the spatial and temporal monitoring of global environment. JAXA has made a new plan of Global Change Observation Mission (GCOM) for monitoring of global environmental change and understanding the mechanism of global environmental change, including global warming. Data obtained from GCOM are necessary for the monitoring of global climate change and the improvement of climate model, and it should bring useful contribution to social benefits.

GCOM is a follow-on satellite observation mission incorporating the technology and results of GLI (Global Imager) and AMSR (Advanced Microwave Scanning Radiometer) on ADEOS-II. The GCOM mission will consist of two series of medium-sized satellites: GCOM-C (Climate) and GCOM-W (Water). GCOM-C satellite will carry the instrument of SGLI (Second Generation GLJ), which is the advanced version of GLI. On the other hand, GCOM-W satellite will carry the AMSR follow-on instrument such as scatterometer like SeaWinds onboard ADEOS-II. Three consecutive generations of satellite with one year overlap will be operated in over 13 years observing period. GCOM is designed to establish a long-term observation for monitoring global environment changes, improving knowledge of climate system, developing climate forecast models, and distributing the environmental data.

#### 1.1 GCOM-C/SGLI

SGLI, optical sensors observe the reflected solar radiation and/or the infrared radiation from the surface of the earth including land, ocean, and cloud using multiple channels for measuring the biological contents (chlorophyll, photosynthetically active radiation, and vegetation index), temperature, snow, and ice cover, and cloud distribution. These data are useful for understanding the global circulation of carbon, estimating radiation budget, monitoring environmental changes, and also our comprehension of primary marine production.

SGLI has 19 spectral channels from near ultraviolet to thermal infrared. In particular, SGLI has some unique channels, which have been used rarely in previous: 380 nm channel for aerosol detection over land, 763 nm for oxygen absorption, and 1,380 nm for cirrus cloud detection. 11 channels from Near-UV to SWIR have a resolution of 250 m at the nadir and 2 channels in the MTIR have a resolution of 500 m, which cover a large portion of the earth's surface with various spatial scales. Various geophysical parameters consisting of atmospheric, oceanic, land, and cryospheric parameters, are retrieved from radiance data from SGLI. These parameters are used for evaluating ocean and land biomass and primary production on a global scale, for generating global fields of clouds, water vapor, and aerosol parameters, and so on (Refer to Table1).

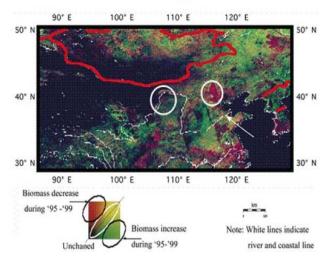
## 2. SIMULATION RESULTS OF SGLI LAND PRODUCT FROM EXISTING DATA

In this chapter, some original SGLI Land products are discussed. These products are estimated by using new and unique channels of GCOM-C/SGLI sensor, and are expected as useful SGLI Land products for understanding and improvement of climate change.

#### 2.1 Change detection of vegetation biomass

SGLI can observe surfaces of the earth on slant in RED-NIR region. This function improves the detection efficiency of vegetation biomass. Conventional biomass estimation method using existing vegetation couldn't reflect the 3D (threedimensional) structure of vegetation canopy. Fig. 2 demonstrates the advantage of multi-angle observation applied to the detection of biomass change for NOAA/AVHRR data. Fig. 2 shows the change of vegetation biomass obtained from multi-angle observation of RED and NIR during 1995 to 1999 in China. In Fig. 1, enclosed regions by white circle show large differences between 1995 and 1999. In these regions, vegetation cover changes strongly.

In the case of Fig. 1, NOAA/AVHRR data obtained from different path were used. For the SGLI, different angle observation is available with along track. It means that SGLI can observe different angle reflectance in almost same atmospheric condition.



Biomass Change '95 - '99

Figure 1. Biomass change detection using multi-angle observation data.

## 2.2 Shadow Index (SI)

The influence of shadow is inevitable to satellite data. In vegetation areas, the ratio of visible shadow space varies widely with tree type, plant growth, season, and so on, because the structure and roughness of vegetation are different each other. Then, taking into account the influence of shadow effect, new vegetation index is developed. This index is named shadow index (SI). The results are shown in Fig. 2. As seen from Fig. 2, SI expresses the difference of

vegetation coverage and type, such as closed and open, or evergreen and deciduous broadleaf. Thus, it is expected that SI is useful for vegetation analysis of land-cover classification, vegetation-type classification, and vegetation biomass estimation, and so on.




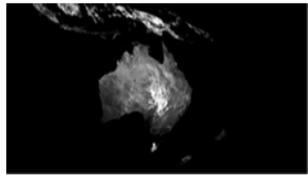
Figure 2. The images of ADEOS-II/GLI 250 m data around Indochina Peninsula on 2003/4/7-2003/4/22. The data shown are (a) NDVI image and (b) shadow index (SI) image in gray scale. Shadow index is estimated by utilizing the normalization method.

# 2.3 Water Stress Trend (WST)

Water is indispensable for animals and plants. The shortage of water is serious for many forms of life, but waterless area is spreading out by the impact of global warming. By monitoring plant growth, it is possible to grasp the water stress state of land, and we developed a new vegetation index, named Water Stress Trend (WST). Water is hard both to warm up and to cool down. This means that temperature variation of vegetation depends on the quantity of water stress. Based on this water characteristic, WST is estimated using the quantity of temperature change.

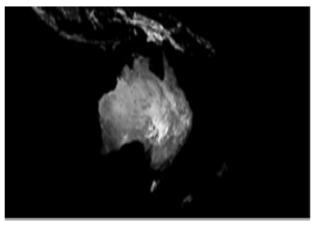
Recently, the drought damage of Australia becomes serious problem. Fig. 3 shows the WST results in two periods. Water stress was little in 2005, but big in 2006. As seen from Fig. 3, though WST in 2005 (Fig. 4 (a)) is small in the whole area, many big areas of WST are there in 2006 ((Fig. 3 (b)).

Therefore, WST which estimated from the accumulation of difference in radiant temperature is useful to detect waterless area.



(a)

## ISPRS Archives XXXVIII-8/W3 Workshop Proceedings: Impact of Climate Change on Agriculture




(b)


Figure 3. The Images are Accumulation of Difference of Radiant Temperature for Area Around Australia. Accumulation of Difference of Radiant Temperature was Calculated Using Day and Night Data. Data are (a) 2005/8/12-2005/8/20 and (b) 2006/8/12-2006/8/20as Observed By Terra/MODIS

# 2.4 Fire Detection Index (FDI)

SGLI does not have 4  $\mu$ m channel which plays a significant role to the forest fire detection for MODIS and upcoming VIIRS data processing, however, SGLI will has finer spatial resolution channels such as 250 m for 1,600 nm and 500 m for 10.8  $\mu$ m. To detect the forest fire from SGLI data, the thresholding technique will be available for 10.8  $\mu$ m, 2,200 nm, 1,600 nm channels. Fig. 4 shows the simulated images of forest fire for ASTER band 4 (1,600 nm) and 13 (10.8  $\mu$ m) by averaging into 250 m, 500 m and 1,000 m of spatial resolution over San Bernardino, CA on 26 Oct. 2003. This result shows that spatial resolution improvement makes the SGLI forest fire detection ability comparable with that of MODIS and VIIRS









(b)

Figure 4. (a) ASTER band 4 (resolution 250m), (b) ASTER band 4 (resolution 1000m)







(d)

Figure 4. (c) ASTER band 13 (resolution 500m), (d) ASTER band 13 (resolution 1000m)

## 3. SUMMARY

The Japan Aerospace Exploration Agency (JAXA; former NASDA) is making up the plan of the Global Change Observation Mission (GCOM) for monitoring of global environmental change. The launch plan is in 2014. SGLI (Second Generation GLI) onboard GCOM-C satellite is one of this mission, and provides optical sensors from Near-UV to MTIR. Characteristic specifications of SGLI are as follows:

- 1. Ultra Violet (380 nm),
- 2. Three direction polarization observation (red and NIR),
- 3. 250 m resolution (from Near-UV to SWIR),
- 4. 500 m resolution (MTIR).

From these new and unique characteristics, SGLI Land products are generate land surface reflectance which are corrected the atmospheric effect enough, and their qualities are high. Therefore, GCOM-C/SGLI data brings useful information on many fields of human benefit.

On 16 Feb., 2005, Kyoto Protocol entered into force, and Third Earth Observation Summit had agreed on 10-Year Implementation Plan for GEOSS. The social benefits on GEOSS mainly focus 9 items, which are disasters, health, energy, climate, water, weather, ecosystem, agriculture, and biodiversity. GCOM seeks to establish a long-term observation system for monitoring global environment changes, improving knowledge of climate system, developing climate forecast models. GCOM-C/SGLI is useful satellite to grasp the absorption quantity of carbon dioxide (CO<sub>2</sub>) for land ecosystem, and to monitor forest area. Therefore, SGLI can contribute effectively to IPCC, Kyoto Protocol, and GEOSS.

Area	Group at	Product #	Category	GLI heritage*1	Descinight +	Production unit •	Grid size +	Belcave threshold*2 -	Stendard occurrery*2.	Target accuracy #2 a
-	-		-	heringe-7	TIR and land 2.2 or		VNR.SWI Land/ceast			
co m m on	Kadiance -	TOA radiance* (including system geometric correction)+2	Standard	A(non-Pol) B(Pol)	both, • Other VNR, SWI: daytime (+special operation) •	Scene +	250m, * offshore: likm, * polarimetory:likm + TIR Land/coast: 500m offshore: likm *	Radiometric 5% (absolute)*3 Geometric<1 pixel+*	VNR.5WI: 5% (absolute), 1% (relative) *3 # TIR: 0.5K (60300K) # Geometric=0.5 pixel #	VNR,SWI: 316 (absolute), 0.525 (relative) *3+ TIR: 0.5K (\$1300K)+ Geometric <tbd pixel+<="" td=""></tbd>
	Surface	Precise geometric correction	Standard	A.e.	Both •	Scene, Global (mosaic 1, 16 days, month)+	250m =*	<1pixel **	<0.5piad •	<0.25pincl •
	Surface reflectance	Atmospheric corrected reflectance (incl. cloud detection) +>	Standard	0.0	Daytime -	Scene, Global (1, 16 days, month)-*	250m - 2	0.3 (<=443nm),** 0.2 (>443nm) (scene) *7 *	0.1 (<=443 nm).+ 0.05 (>443 nm) (seenc) *?	0:05 (<=443am); * 0:025 (>443am) (scene)*7
	Vegetation and carbon cycle + Temperature	Vegetation index +* fAPAR +*	Standard	1 8 4	Daytime **	Scene, Global (1, 16 days, month)=	250m -*	Grass: 25%, forest: 20% (scene) # Grass: 50%, forest: 50% #	Grass: 20%, forest: 15% (scene)= Grass: 30%, forest:20%=	Grass: 10%, forest: 10% (scene) => Grass: 20%, forest: 10%+
La		Leaf area index # Above-ground biomass # Vegetation ranghress index	Standars Standars	1 84	Duytime •	Scene, Global (1, 15 days, month)=	lkm • lkm •	Grass: 50%, forest: 50% et Grass: 50%, forest: 100% e Grass: and forest: 40% (scene)	Gross: 30%, forest:30% = Gross: 30%, forest: 50% = Onios and forest: 20% (scene)	<b>Kirass and Evest: 10% (some</b>
nd-		Shadew index -	Standard	1 B#	Poth+	Scrac, Global (1, 16 days,	250m, 1km + 500m +	Gross and forest: 30% (scene) <3.0K (scene)+		Grass and forest: 10% (seen)
		Surface temperature +	Standard Research		Durtine •	clabal (month, year)	500m **	N/A.	<2.5% (some) *	30% (searly)#
	Application	Land net primary production Water stress friend 42	Rescard		N/A +	Scrie, Global (1, 16 days, month)	500m -	N/A =	NIA -	10% *13 (error judgment rate) -
		Fire detection index +2	Research	11 11	Both*12 4	Scene +2	500m +2	N/A 🛩	NIA •1	20% *14 (error judgment rate) -2
		Land cover type #	Recard	1 8 4	Duyting #	Global (menth, scasen)+/	250m #	N/A 🕈	N/A •*	30% (error judgment rate)
		Land surface albedo P	Research	8.0	N/A ==	Scene, Giobal (1, 16 days, month) -	likm 🕹	N/A 🛩	N(A.=)	10% •
	Cloud •*	Cloud flag/Classification •	Standard	1 A.F	Both •	Scene, Global (1 day, month)	- lkn -	10% (with whole-sky camera)+*	Incl. below cloud arasant -	Inci, below cloud amount-
		Classified cloud fraction			Daytime *	Global (1 day, month) •	_	20% (on solar irradiance)**	15% (en solar irradiance)*9	10% (on solar imadiance)*5
		Cloud top temp/height ** Water cloud OT/effective	Standard		Both •*	Soone, Giebal (1 day, month)	-	1K*4+ 10%/30% (Cloud		1.5K/lkn (temp/height)*5
		naclinas +/	Standard	-	Dayting *	Soene, Giebal (1 day, month)	1	OT/radius <sup>96</sup>	100% as CLW*7 -	50%*7/20%*8 •
- 12		Ice cloud optical thickness- Water cloud geometrical			Duytine •	Scene, Global (1 day, month)	likm (soene), +* 0. lideg (global) +*	36%*0	70%*8.	20%*8
ph os		thickness *	Researd	-	Daytine **	Scene, Giebal 11 day, month		N/A -*	NIA-*	300m +
1 H 4	Accoult	Aerosol over the ocean - Land aerosol by near UV -	Standard Standard		Daytime #	Scene, Girbal. (1 day, month) Scene, Girbal. (1 day, month)		0.1 (Monthly va 670,865)*10	0.1(scene va_670,865)*10.	0.05 (scene va_670,865) • 0.1(scene va_280) •
		Acresol by Polarization	-		Duytine *	Scene, Givbal (1) day, month, Scene, Givbal (1) day, month		0.15 (Morthly ta_380)*10. 0.15 (Morthly 10	0.15 (scene na_380)*10+ 0.15 (scene na_670,865)*10	0.1 (some ta_670.865) -
		Long-wave radiation flux	-	C	Durtine -	Scene, Giebal. (1 day, month)		T2_670,865)*10-	NA	Downward HW/m2, spward
	budget -	Short-wave radiation flux.	Research	_	Dayting -	Source, Global 11 day, month		N/A -	NIA-	13Wim2 (monthly) = Downward 13Wim2, upware 10%/m2 =
Ana	Groupe	Product o	Category	GL/	Dayinight 0	Production units:	Crid size 0	Belows throbald <sup>*2</sup>	- · · · · · · · · · · · · · · · · · · ·	
1000	Group+		Category	heritage*1	Dayougue	Production and +-	CAPTADS	Reference Unrohold 2017	Standard occuracy*2+	Target accuracy*2.4
		Normalized water-leaving			Destinar el				\$0% (<500mm)+*	30% (<600em) **
		radiance (incl. cloud	Standard	B ~	Destinanti	Scene, Global (1, 8 days,		60% (443-565 nm) +		
	Ocean color	radiance (incl. cloud detection) + Aimospheric correction			Deytime +	Sozze, Global (1, 8 days, month)+*			0.5W/m2/sm/am (>600nm)	0.25%//m <sup>2</sup> /striam (>600mm)
	Ocean coler	radiance (incl. cloud detection)++ Atmospheric correction parameter ++ Photosymfretically available	Standard Standard Standard	B	Daytime +	monfi)+* Sorre: Global (1, 8 days,		60% (442-565 nm) - 89% (AOT@865 nm) - 20% (10km/month) -	0.5W/m <sup>2</sup> /sm/am (>600nm) 50% (AOT@865am)+*	0.25%/m <sup>2</sup> /m <sup>2</sup>
	Ocean coler	radiance (incl. cloud detection) + Atmospheric correction parameter + Photosymbotically available radiation +	Standard Standard	A.F	Daytime +	month)+* Some, Global (1, 8 days, month)+* Some, Global (1, 8 days,	Coart: 250m+/	80% (AOT@865mm) ~ 20% (10kmimonk) ~	0.5Wim <sup>2</sup> /emirn (>600nm) 50% (AOT(i)865mn)~ 15% (10km/month)~	0.25%//m <sup>2</sup> /striam (>600mm)
	Ocean coler	radiance (incl. cloud detection) + Almospheric correction parameter + Photosymbolically available radiation +	Standard	A =		Some Global (1, 8 days,	Coasit: 250m +/ Offshore: Rem +/ Offshore: a	80% (AOT@865mm)~	0.5W/m <sup>2</sup> /am/um (>600mm) 50% (AOT(@865mm) ** 19% (10km/month) ** N(A **	0.25%/w2aarium (>600am) 30% (AOT@865am) ~ 10% (10km/morth) * 30% ~
	Ocean coler	radiance (incl. cloud detection) + Almospheric correction parameter + Photosymbolically available radiation +	Standard Standard Research	A =	Deștime +1 Deștime +1	month)+* Soene, Global (1, 8 days, month)+* Soene, Global (1, 8 days, month)+*	Cault 250m++ Offshore: Ben++ Global: 4-9km++	80% (AOT@865mm) ~ 20% (10kmimonk) ~	0.5Wim <sup>2</sup> /emium (>600mm) 50% (AOT(i)865mm)~ 15% (10km/month)~	0.25%/w2aarium (>600am) 30% (AOT@865am) ~ 10% (10km/morth) * 30% ~
	Ocean color	radiance (incl. dead detection)= Attrospherie correction parameter = Photosynthetically available radiation = Eaphorie zone depth = Chlorophy(I-a concentration Suscended solid	Standard Standard Research	A = A = B =	Daytime +	month)+* Some, Global (1, 8 days, month)+* Some, Global (1, 8 days,	Cault 250m++ Offsbore: Ban +- Global: 4-9km +-	89% (AOT))/865mm) ↔ 20% (H0kminonk) ↔ N/A ↔	0.5W/m <sup>2</sup> /am/um (>600mm) 50% (AOT(@865mm) ** 19% (10km/month) ** N(A **	0.25%/m <sup>2</sup> sarian (>600ar) 30% (ADT@365ar) ~ 10% (10km/morth) + 30% ~ -35 to +50% (officiency, -50
0		radiance (incl. cloud detection) = Amospheric correction parameter - Photosynthetically available radiation = Esphosic zone depth = <sup>1</sup> Chicosophyli-a concentration Suscerned tudid concernation =	Standard Standard Research Standard	A = A = B = A = A =	Deștime +1 Deștime +1	month)+ Some Giebal (1, 8 days, month)+ Some Giebal (1, 8 days, month)+ Some, Giebal (1, 8 days,	Casti: 250ra+* Offsbore: Ben +* Global: 4-9km +*	89% (AOT()(865mm) = 20% (10kmimont)) = N/A = =60 to +150% (offshore) =	0.5Wim <sup>2</sup> /sm/um (>600mm) 50% (AOT(6865mm)+* 15% (IOKm/month)+* N/A+* -60 to +150%+*	0.25%/w25amiam.(>6000am) 39% (AOT(a)865am)=* 10% (100m/morth)=* 30%=* -35 to +50% (effibere), ~50 to +100% (const)=*
		radiance (incl. cloud detection) = Atmospheric correction parameter = Photosynthetically available radiation = Esphoric zone depth =? Chikoophyli-a concentration Suscended solid concernation = Celered dissolved engine matter =	Standard Standard Research Standard Standard	A = A = B = A =	Deștime +1 Deștime +1	month)+ Some Giebal (1, 8 days, month)+ Some Giebal (1, 8 days, month)+ Some, Giebal (1, 8 days,	Court: 250m++ Offstore: Ben +- Giobal: 4-96cm +-	89% (AOT()(855nm) = 20% (H0kmintenth) = N/A = =60 to +150% (offblore) = =60 to +150% (offblore) =	0.5Wim2intun (>600mm) 50% (AOT((8865mt)-* 13% (Dimmonft) * N(A * -60 to +150% * -60 to +150% *	0.25%/m <sup>2</sup> /attrians.(>660mm) 30% (AOT)((3658mm) =* 10% (105mmonth) =* 30% (105mmonth) =* 30% (officience), =50 to =100% (count) =* -50 to =100% =* -50 to =100% =* -50 to =100% =* -50 to =100% =*
0 8		ndiance (incl. cload detection's Anthosphetic correction parameter and the parameter and the parameter and the parameter and the Eaphonic zone depth of Supercharge and the Supercharge and the Celebrard anticipation Supercharge antipation Supercharge an	Standard Standard Research Standard Standard Standard	A =	Daytime + Daytime + Daytime -	month)++ Some, Cabbel (1, 8 days, month)+ Some, Cabbel (1, 8 days, month)++ Some, Cabbel (1, 8 days, month)++ Some, Cabbel (1, 8 days, month)++	Offshore: Ben +* Global: 4-9ken +*	80% (AOT(6)845 mm) = 20% (D0mimonit) = N/A = =60 = 150% (offshort) = =60 = 150% (offshort) = =60 = 150% (offshort) =	0.5%/m2/mtum (>600mm) 50% (AOT((885mm) + 15% (00mtmasth) + N(A + -60 to +150% + -60 to +150% +	0.25%/m <sup>2</sup> -autienc-640em) 30% (AOT(§865mm) =* 10% (10km/month) +* 30% s* -35 to +50% (offikers) =* -55 to +10% (const) =* -50 to +10% s* -50 to +10% s* a (440; RMSH0.25, bbp (5%) (25%)=25, bbp
0 8	In-water +	ndance (incl. cload detection's Armospherie correction parameter - status rabition - Eaphorie zone depth - Eaphorie zone depth - Chikosphyl-l- concentration Secretarios ded <u>concourrerism</u> - Celtered disobed engane matter - Insteat - Eaphorie option graperties Sen-surface temperature -	Standard Standard Research Standard Standard Research	A = A = B = A = A = A = A = C =	Daytime + Daytime + Daytime + Daytime +	month/s= Some Cathod (1, 8 days, month/s= Some, Goldal (1, 8 days, month)= Some, Goldal (1, 8 days, month)= Some, Goldal (1, 8 days, month)= Some, Goldal (1, 8 days, month)=	Offshore: Iken +' Global: 4-9ken + Coast: 500m +' Coast: 500m +'	$\begin{array}{c} 0.955 \; (\rm AOT[0]5451ms] = \\ 2075 \; (\rm HORMITSORE) = \\ \rm N/A = \\ -60 \; \approx +15075 \; (\rm sORMore) = \\ -60 \; \approx +15075 \; (\rm sORMore) = \\ -60 \; \approx +15075 \; (\rm sORMore) = \\ \rm N/A = \\ \rm N/A = \end{array}$	0.5Wim2vestum (>6885ee) 50% (AOT(8885ee)) +* 15% (Bikratmonth) +* N(A +* -661 to +150% +* -661 to +150% +* -661 to +150% +* N(A +*	0.25%/m <sup>2</sup> -autienc-640em) 30% (AOT(§865mm) =* 10% (10km/month) +* 30% s* -35 to +50% (offikers) =* -55 to +10% (const) =* -50 to +10% s* -50 to +10% s* a (440; RMSH0.25, bbp (5%) (25%)=25, bbp
0 8	In-water +	ndance inst. cload detection Annospherie correction Pheterscripter(cally southbur- nations - Espheric need appli-4 Chknophyll-a concentration Scorended solid Colorent optical properties Scorent optical properties Scorent optical properties Colorent presentary Desired presentary Desired presentary Desired presentary Desired presentary	Standard Standard Research Standard Standard Research Standard	A = A = B = A = A = C = A =	Daytime +1 Daytime +1 Daytime +1 Daytime +1 Daytime +1	months** Some: Cashali (1, 8 dops, some: Cashali (1, 8 dops, month).** Some: Cashali (1, 8 dops, someths** Some: Cashali (1, 8 dops, Some: Cashali (1, 8 dops, Some: Cashali (1, 8 dops, Some: Cashali (1, 8 dops, someths* Some: Cashali (1, 8 dops, months*	Offshore: Ben +* Global: 4-9ken +*	88% (AOT)((3845am) - 20% (10km/model) - N/A = -66 to ±150% (offbhore) + -66 to ±150% (offbhore) + -66 to ±150% (offbhore) - N/A = 0.8K (daytine) +	0.5%(m <sup>2</sup> -testum (>609ma) 5%5(AOT((2005mm)+ 15%5(BERTHEND)) 15%5(BERTHEND) 16%5(BERTHEND) -6%10+150%+ -6%10+150%+ 16%5(A) 8%7(A) 0.5% (day A) night time)+	0.25%/m2-2amium (>6000my) 30% (AOT)(2865mx)= 10% (100mmonth) 10%= -35 to >50% (officience, >50 to =100% (const)= -50 to =100% (officience, >50 to =100% (const)= -50 to =100% (officience, >50 0.68 (day and sight imay) 20% (masher) > 50 (masher) 20% (masher) > 50 (masher) > 50 (masher) 20% (masher) > 50 (masher)
0 8	In-water + Temperature	ndance (incl. cload detection)= Armospherie correction realistics = Esposize core depth = Chknophyll=a concentration Scoperskell solid Colomarization = Colomarization = Colomarization = Colomarization = Colomarization = Scoperskell solid Coloma in promary = productor dr. Phyrogenation functional type = Red tide =1	Standard Standard Research Standard Standard Research Standard Research	A = A = B = A = A = C = C = C =	Daytime + Daytime + Daytime + Daytime + Daytime + Both + Daytime +	nonlb* Some Cohnt (1, 8 days, nonlb* Some, Cohnt (1, 8 days, nonlb*	Offsheer, Hear + Global: 4-9em + Coust: 500m + Coust: 500m + Coust: 500m + Others: Same as above- Coast: 250m +	99% (AOT9)555 temp 20% (Hkm80x000) N(A -* 68 - w +155% (c)fblow) +- 68 - w +155% (c)fblow) 68 - w +155% (c)fblow) N(A -* 0.88 (doptime) -* N(A -* 	0.5%cm22estum (>6498as) 59%cA07(6985am)= 13%c(038mash)= NA+ -66 to +1595c* -66 to +1595c* -66 to +1595c* -66 to +1595c* 0.5K iday & sight time)* NA+	0.25%/m2.2m1/am1(-6406mm) 30% (AOT)(2865mm)=* 10% (100m1mcm1)=* 10% (100m1mcm1)=* 10%=* -55 to -10% (refinited), -50 to -10% (refinited), -50 to -10% (refinited), -50 to -10% (refinited), -50 to -50 to -100% * -50 to -100% * (540 y and sight ims)- 20% (massive 1), -50 cms: (adjusted) and ref of happen main (refinited))* 20% (massive 1), -50 cms: (adjusted) and ref of happen main (refinited))* 20% (massive 1), -50 cms: (adjusted) and ref of happen main (refinited)* 20% (massive 1), -50 -50 to -100% (ref of happen main (refinited)* 20% (massive 1), -50 -50 -50 -50 -50 -50 -50 -50
0 8	In-water + Temperature	ndance (incl. cload detection): Atmosphere correction Pheneyenheticity available realistics Explorite correcting available explorite correcting Chicknophyll-a correcting Conservation and di conservation and	Standard Standard Standard Standard Standard Research Research	A + A + B + A + A + C + C + C +	Daytime +- Daytime +- Daytime +- Daytime +- Daytime +- Daytime +-	month>** Some: Calmbit (1, 8 dops, month).** Some: conduct(1, 8 dops, month).** Some: Calmbit (1, 8 dops, Some: Calmbit (1, 8 dops, Some: Calmbit (1, 8 dops, Some: Calmbit (1, 8 dops, month).** Some: Calmbit (1, 8 dops, month).**	Offsteer, Hen + Good: 4-96m + Oters, Sing 4 a the Oters, Same 4 a	89% (AOT)(((85%))(0)) - 20% (((30%))(0)) - N2A - -60 to +155% (((filtanc)) - -60 to +155% ((filtanc)) - -60 to +155% ((filtanc)) - N2A - 0.8% ((dipline)) - N2A - N2A -	0.5%cm22mires (>609m) 5%%cAOT(6865m)+ 13%(587mires))+ NA+' -681to +15%s+' -681to +15%s+' -681to +15%s+' 0.5%kig, might time)+ NA+' NA+' NA+' NA+'	0.25%/m2-2as/as (-560esry) 39% (AOT)(2855esr) - 10% (0025meth) 30% - -35 to -59% (officers, -50 to -109% (cccal) - -50 to -109% (cccal) - -50 to -109% - (cccal) - 50 to -100% - -50 to -100% - (cccal) - 50 to -100% - -50 to -50% - -50% -
0 8	In-water + Temperature	ndance inst. cload detective Annopherie corrector Phetersernhetectig workhole enderstein e Esplosize core depth « Chknophyll-a concentration Scorended solid Colorant prenary postederstein Colorant prenary postederstein Physpelastice inspectation Colorant prenary postederstein Red tide « Red tide »	Standard Standard Research Standard Standard Research Research Research Research Research	A + A + B + A + A + C + C + C + C + C + C + C + C	Destine +1 Destine +1 Destine +1 Destine +1 Bods+1 Destine +1 Destine +1	month>* Some: Gahni (1, 8 Gop. month).* Some: month).* Some: Gahni (1, 8 Gop. month).* Some: Gahni (1, 8 Gop. month).* Some: Gahni (1, 8 Gop. month).* Some: Gahni (1, 8 Gop. month).* Some: Gahni (1, 8 Gop. month).*	Offsteer: Hen +' Global: 4-Nem + Casast: 500m +' Chern: Same as above- Casast: 250m +' Othern: Same as above- Casast: 250m +' Othern: Same as above- Casast: 250m +' Offsteer: Ban +'	99% (AOT9)555.emp 20% (Hkm8inson0.) or N(A.or -68 as +555% (offshore) or -68 as +555% (offshore) or -68 as +555% (offshore) or N(A.or N(A.or N(A.or N(A.or)	0.5%cm22mires (>609m) 5%%cA07(6985mr)=- 15%(62878mr)=1 15%(62878mr)=1 15%- -66 to +15%%- -66 to +15%%- -66 to +15%- N(A =- N(A =- N(A =- N(A =-	0.25%/m <sup>2</sup> .am'am (*.660exy) 30% (AOT)(2865exy) 10% (100mmerch) 10% (100mmerch) 30% -55 to -10% (refinitered) 50 to -100% re- 50 to -100% re-
0 8	Temperature Agentication	ndance inst. doad detection/en Annophere correction Pheneyenhetically southable maintain and annophere Explorite zone of agent Chickophyll-a concentration Chickophyll-a concentration Concernst and annophere Haberett optical properties Becesstrate temperature = Concern net presay production and presay and annophere Physiophanitem functional 1989 et al.	Standard Standard Standard Standard Standard Research Research Research Research Research Standard	A +	Daytime +1 Daytime +1 Daytime +1 Daytime +1 Bods +1 Daytime +1 Daytime +1 Daytime +1 Daytime +1	month>** Some: Calmbit (1, 8 dops, month).** Some: conduct(1, 8 dops, month).** Some: Calmbit (1, 8 dops, Some: Calmbit (1, 8 dops, Some: Calmbit (1, 8 dops, Some: Calmbit (1, 8 dops, month).** Some: Calmbit (1, 8 dops, month).**	Offsteer, Hen + Good: 4-96m + Oters, Sing 4 a three Oters, Same 4	89% (AOT)@551em)           20% (10km/month) +           N/A +*           -60 to ±150% (offbare) +*           -60 to ±150% (offbare) +*           N/A +*           0.8K (objetime) +           N/A +*	0.5%cm2-texture (>4098m) 5%%cAOT((0265m))+ 15%c(02675m80)+ N(A+' -66 to +150%s* -66 to +150%s* -66 to +150%s* -66 to +150%s* -68 to +150%s* -76 to +150%s* -77 to +1	0.25%/m2-2astram C-6406erg 39% (ADDTigReStand) ~ 10% (ADDTigReStand) ~ 30% ~ -35 to ~10% (officient), ~2 to ~109% (could ) -50 to ~100% ~ -50 to ~100% ~ (state) 20% (down 20% could ) -50 to ~100% ~ (state) 20% (down 20% could ) -50 to ~100% ~ -50 to ~100% ~ (state) 20% (down 20% could ) -50 to ~100% ~ -50 to ~100% ~
0 8	In-water + Temperature Application	ndance (incl. cload detection): Atmospherie correction Pheneyenheticity available realization Explosite zone of the Sumerchick addition Sumerchick addition Sumerchick addition Sumerchick addition Sumerchick addition Sumerchick addition Sumerchick addition Sumerchick addition Sumerchick addition Sumerchick addition Red table of Sumer level and Sumerchick Sumer level addition Sumer leve	Standard Standard Research Standard Standard Research Research Research Research Research Research Research Standard Standard Standard	A > A > B > A > A > A > C > C > C = B B A A	Daytime + Daytime +	month3+* Seeme: Gashati (1, 3 Kaya, month3+* Seeme, Gashati (1, 8 Kaya, month3+* Seeme, Gashati (1, 8 Kaya, month3+* Seeme, Gashati (1, 8 Kaya, Kama, Gashati (1, 8 Kaya, month3+* Seeme, Gashati (1, 8 Kaya, month3+* Seeme, Gashati (1, 8 Kaya, month3+* Area, Gishati (1, 8 Kaya, Maria, 10 Gaya- Area, Gishati (1, 8 Kaya, Maria, 10 Gaya-	Officer: losa * Golds: 4-Ren * Court: 550ta * Oters: Same as above: Court: 250ta * Oters: 250ta * Ote	89% (AOT)(\$554mm)           20% (Hkmistant) ~           N(A.*)           -66 m +150% (offshore) ~           -66 m +150% (offshore) ~           -66 m +150% (offshore) ~           -68 m +150% (offshore) ~           0.88 (obj(inc) ~           N(A.*)	0.5%cm22mires (>609m) 5%%cA07(6985m)=- 15%(6287mines)=- 15%(6287mines)=- 15%- 16% to +155% + -66 to +155% + -67 to +155	0.25%/m2-2amian (>4600exp) 30% (AOT)g845exp) = 10% (108mmenth) = 10% (108mmenth) = 30% ( -35 to >10% (officero, >50 to >10% (officero, >50 to >10% (officero, >50 to >10% (officero, >50 (state: passission: 0.5 May (state: passission: 0.5 May 10% (state: 0.5 Ma
0 0 0	Temperature Agentication Agentication	ndance (incl. cload detectory on Annosphere, correction Pheneyenhetically available includes Pheneyenhetically available Detectory and the second statistic concerning of the concerning of the	Standard Standard Research Standard Standard Research Research Research Research Standard Research Standard Standard	A	Daytime + Daytime +	acceller* Some Cohnt (1, 8 dop. acceller* Some, Cohnt (1, 8 dop. month)-* Sreme, Cohnt (1, 8 dop. month)-* Some, Cohnt (1, 8 dop. month)-* Some, Cohnt (1, 8 dop. acceller* Some, Cohnt (1, 8 dop. acceller* Some, Cohnt (1, 8 dop. acceller* Some, Cohnt (1, 8 dop. acceller* Area (Statel (1, 8 dop. acceller*)	Officer: Ice * Gold: 4-Acc * Coast 500* Coast 500* Officer ice a shore Officer ice a shore Coast 250* Officer ice a shore Coast 250* Officer ice a shore Coast 250* Officer ice a shore Coast 250* Officer ice a shore Officer ice a shore	89% (AOTigi551am) - 20% (Rammont) + N/A - -60 to +150% (athlease) + -60 to +150% (athlease) + -60 to +150% (athlease) + N/A + N/A - N/A - N/	0.5%cm2-beires (>6098m) 5%%cAOT(6985em)-4 175%(5287cm808)-4 NA.4 -661 to ±152%s <sup>-4</sup> -661 to ±152%s <sup>-4</sup> -661 to ±152%s <sup>-4</sup> -661 to ±152%s <sup>-4</sup> NA.4 <sup>4</sup> NA.4 <sup>4</sup>	0.25%/m2-2amian (>4600erg 39% (AOT)g865eng) = 10% (AOT)g865eng) = 10% (OBEN 1995) = 30% = -35 for -10% (oBEN 1995) = -55 for -10% (oben 2005) = -59 for -100% e -59 for -100% e -59 for -100% e (4409) - ENERGIN -25, No (4409) - ENERGIN -25, No -350 (-6% -0% -0% -0% -0% -0% -0% -0% -0% -0% -0
0 8 20 0 1 20 0 1 1 0 1 1 1 1 1 1 1 1 1 1 1	Temperature Agentication Agentication	ndance (incl. cload detection)= Annopherie correction February heterically available relativation Explore acress of the second second concernation of the second second provide second second second concernation of the second second second concernation of the second second second concernation of the second second concernation of the second second second second concernation of the second second second second concernation of the second second second second second concernation of the second second second second second concernation of the second second second second concernation of the second second second second second second concernation of the second second second second second second second concernation of the second	Standard Standard Research Standard Standard Research Research Research Research Research Research Research Standard Standard Standard	A > A > B > A > A > A > C > C > C = B B A A	Daytime + Daytime +	accellor* Seem: Cohenit (1, 8 dop. accellor* Seem: Cohenit (1, 8 dop. month)-* Seem: Cohenit (1, 8 dop. accellor* Seem: Cohenit (1, 8 dop. accellor* Seem: Cohenit (1, 8 dop. accellor* Seem: Cohenit (1, 8 dop. accellor* Seem: Cohenit (1, 8 dop. accellor* Area (Statell (1, 8 dop. accellor* Area (Statell (1, 8 dop. accellor* Area (Statell (1, 8 dop. accellor* Area (1, 8 dop.) Area (1, 8 dop.)	Offshere, Ikea * Goldel, 4-Aca * Offshere, 14-Aca * 10-Aca * 20-Aca * 20-Aca * 10-Aca * 20-Aca * 20-Aca * 10-Aca * 20-Aca	89% (AOTigi553am) - 20% (IGaminocit) - -66 to +150% (offbare) - -66 to +150% (offbare) - -66 to +150% (offbare) - -66 to +150% (offbare) - N/A	0.5%cm22mires (>609m) 5%%cA07(6985em)=- 15%(628789m)=- 15%(628789m)=- 15%c- -6610+155%c- -6610+155%c- -6610+155%c- -6610+155%c- 3%A	0.25%/m2-2sm2am (>4000erg 30% (AOT)g845dam) = 10% (108m3m2m3) 10% (108m3m2m3) 30% = -35 to >10% (officerck, >5 to >10% (officerck, >5 to >10% (officerck, >5 to >10% (officerck, >5 0.6% (04ay and algebraics) 20% (masshbp1) = 20% (masshb
о и ж <sup>3</sup> Ст. 9, 8, 12	Temperature Application Application	ndance (incl. cload detection): Atmosphere correction Phenomenal and the second second phenomenal and the second second second second second second second concentration and di- concentration and di- dices and the second second distance distan	Standard Standard Research Standard Standard Research Research Research Research Standard Research Standard Research Standard Research	A > A > A > A > C > C > C = B - B - B - A - B -	Disytime + Disytime +	man(b)=* Some: Gahn((1, 1 & Koys, man(b)=* Some: gan(b)=(3 & Koys, man(b)=* Some: Gahn((1, 8 & Koys, man(b)=* Some: Gahn((1, 6 & Koys)=* Some: Gahn((1, 6 & Koys)=* Some: Gahn((1, 6 & Koys)=* Some: Gahn((1, 6 & Koys)=* Some: Gahn((1, 6 & Koys)=*)	Offshere, Ikea - Goldel, 4-Aea - Coast. 500na - Olery, Same as above- Olery, Same as a set of the same as a set of the sa	89% (AOT)(0554mm)           20% (Hkmission) ~           N(A.*)           -68 w +55% (offshore) ~           -68 w +55% (offshore) ~           -68 w +155% (offshore) ~           -80 w +155% (offshore) ~           N(A.*)	0.5%cm22mires (>609m) 5%%cA07(6865m)= 15%(52mires)= 15%(52mires)= 15%(52mires)= 16%(52mires)= -6%(52mires)= -6%(52mires)= 0.5%(52mires	$\begin{array}{c} 0.2590/m^{2} (arcsin (>4000 erg) \\ 30% (AOT)g865 erg) = \\ 10\% ((100 arc trees)) = \\ 10\% ((100 arc trees)) = \\ 10\% (= \\ 10\% (erg) = \\ -35 to > 10\% (erg) = \\ -50 to = 100\% (erg) = \\ -50 to = 100\% (erg) = \\ (240) (MSHC - 35, Mg + 100\% = \\ (240) (MSHC - 35, Mg + 100\% = \\ 0.65 (to + 100\% (erg) = \\ 0.65 (to + 100\% (erg) = \\ 0.65 (to + 100\% (erg) = \\ 10\% (erg) = \\$
0 CE 280 CE 280	Temperature Agentication Agentication	ndance inst. doad detection Amonghem correction Processing and the second Processing and the second Processing and the second second concerning and the second second second second second second second second second second concerning and the second second concerning and the second	Standard Standard Research Standard Standard Research Research Research Research Research Research Standard Standard Standard Standard Standard Standard	A           A           B           A           A           A           A           C           C           C           B           C           B           A           B           A           B           A           B           A	Daytime + Daytime +	months+ Some: Gabriel (1, 8 Gys, month)+* Some: months+* Some: Gabriel (1, 8 Gys, month)+* Some: Gabriel (1, 6 Gys, month)+* Some:	Offshere, Isa * Goldel, 4-Ren * Goldel, 4-Ren * Court: 500x * Court: 500x * Court: 500x * Court: 250x * Other: Same as above: Court: 250x * Court: 2	99% (AOTigi554mm) - 20% (10mmont) - NiA.* -60 a: 150% (offbare) - -60 a: 150% (offbare) - -60 a: 150% (offbare) - NiA.* 0.8K (objetine) - NiA.*	0.5%cm22mire (>609ac) 5%c6.07%685emj= 15%c6.07%685emj= NA = -66 to +15%5 = -66 to +15%5 = -66 to +15%5 = -66 to +15%5 = NA =	0.25%/m2.2smiam (>4600erg 30% (AOT)g865em) = 10% (108minosh) = 10% (108minosh) = 10% (108minosh) = -35 to >10% (offikerc), >5 to >10% (offikerc), >5 to >10% (offikerc), >5 to >10% (offikerc), >5 0.4% (officer), 23, May (5%) 885% (23, May 10% (officer), 23, May (10% and alphanet new of Tange 10.4% (officer), 25, May 10% (officer), 25, May 20% (officer), 25, May 20% (officer), 25, May 10% (officer), 25, May 20% (office
о и ж <sup>3</sup> Ст. 9, 8, 12	In-water + Temperature Actification	ndance inst. doad detection/ Annoptom correction Processing and a second second relation of the second second Beacond and a second second concernstance of the Beacond disolved argues Colored disolved argues Beacond second arguments Colored disolved argues Beacond second argument Beacond second argument Beacond second argument Beacond second argument Beacond second argument Beacond second argument Red tide - mails second merged second like (doad detection) Beacond second argument Beacond second argument Beacond	Standard Standard Research Standard Research Research Research Research Research Research Research Standard Research Res	A = B = A = A = C = C = C = B = B = A = C = B = B = A = C = B = A = C =	Daytime + Daytime +	months+ Seem: Cabled (1, 8 days, months+ Seem: Cabled (1, 8 days)+ Seem: Cabled (1, 8 days)+ Seem: Cabled (1, 6 days)+ Seem: Seem: S	Officher: Ikar * Goldet, #Akar * Officher: Ikar * Officher: Same a shore- Officher: Same a shore- Same a shore	89% (AOT)@555mm)           20% (100mmont) +           N/A +           -60 m + 150% (offbare) +           -60 m + 150% (offbare) +           -60 m + 150% (offbare) +           N/A +           0.8K (objetine) +           N/A + <td< td=""><td>0.5%cm2-testare (&gt;4098m) 5%%cAOT(0285m)-4 13%(52875m30)+6 NA.4 -461 to +150%s<sup>-4</sup> -461 to +150%s<sup>-4</sup> -470 to +150%s<sup>-4</sup> -470 to +150%s<sup>-4</sup> -470 to +150%s<sup>-4</sup> -470 to +150%s<sup>-4</sup></td><td>0.2593/m<sup>2</sup>-2artum (&gt;4600erg) 39% (ADT)globland) 10% (ADT)globland) 10% (&gt;10% (&gt;10% (&gt; -55 to ~10% (&gt;10% (&gt; to ~100% (&gt; 0000)) -59 to ~100% (&gt; -59 to ~100% (&gt; -50 to ~1</td></td<>	0.5%cm2-testare (>4098m) 5%%cAOT(0285m)-4 13%(52875m30)+6 NA.4 -461 to +150%s <sup>-4</sup> -461 to +150%s <sup>-4</sup> -470 to +150%s <sup>-4</sup> -470 to +150%s <sup>-4</sup> -470 to +150%s <sup>-4</sup> -470 to +150%s <sup>-4</sup>	0.2593/m <sup>2</sup> -2artum (>4600erg) 39% (ADT)globland) 10% (ADT)globland) 10% (>10% (>10% (> -55 to ~10% (>10% (> to ~100% (> 0000)) -59 to ~100% (> -59 to ~100% (> -50 to ~1
о и ж <sup>3</sup> Ст. 9, 8, 12	In-water + Temperature Actification	ndance (incl. cload detection)= Atmospherie corrections relations Explosite corrections Explosite corrections Concorrections Concorrections Concorrections Concorrections Concorrections Concorrections Concorrections Concorrections Concorrections Concorrections Concorrections Concorrections Concorrections Concorrections Concorrections Concorrections Red tide= Red tide= Red tide= Concorrections Concorrection	Standard Standard Standard Standard Standard Standard Standard Research Res	A - B - A - A - A - C - C - C - B -	Disytime + Disytime +	month/s=" Source: Calculat (1, 3 Kays, month/s=" Source: Calculat (1, 3 Kays, month/s=" Source: Calculat (1, 3 Kays, Source: Calculat (1, 3 Kays, Source: Calculat (1, 3 Kays, Source: Calculat (1, 5 Kays, Source: Calculat (1, 8 Kays, Source: Calculat (1, 8 Kays, source):=" Source: Calculat (1, 8 Kays, month/s=" Source: Calculat (1, 6 Kays, month/s=" Source: Calculat (1, 6 Kays, Marce: Calc	Offshere, Bear - Goldel, 4-Ren - Goldel, 4-Ren - Offster, Same as above Offster, Same as ab	89% (AOTigi555am) - 20% (IGaminocit) - -60 to +150% (offbare) - -60 to +150% (offbare) - -60 to +150% (offbare) - -60 to +150% (offbare) - N/A	0.5%cm2-better (>6090m) 5%C-6.07%(8850m)+ 13%(5%cm3m)+ NA+ -6% to +15%c+ -6% to +15%c+ -6% to +15%c+ NA+ -6% to +15%c+ NA+ NA+ NA+ NA+ NA+ NA+ NA+ NA	0.2590/m2/ant/an (-6400erg) 39% (AOT)g865erg) = 10% (1002x1004) -30% - -35 for -50% (offiliere), -5 for 100% (cont) = -50 to 100% (cont) = -50 to 100% - -50 to 100% - (44002 KMS005 - 25, Mog (4500 g805 - 25, Mog (450 g805 - 25, Mog (450 g805 - 25, Mog (450 g805 - 25, Mog (450 g805 - 25) (450 g805 - 25) -5 for -50% (4
0 2 2 2 2 2 2 2 2 2 2 2 2 2 2 2 2 2 2 2	Temperature Acolication Acolication Surface Frozenica-	ndance inst. doad detection Amonghem correction Processing and the second mature Processing and the second Explore accessing and Chicosphylise accessing Second and an accessing accessing accessing accessing accessing accessing accessing accessing accessing accessing accessing accessing accessing accessing accessing accessing accessing	Standard Standard Research Standard Standard Research Research Research Research Research Research Research Research Research Research Research Research Research Research	Α = Α = Α = Α = Α = Α = Ο =	Daytime + Daytime +	months+ Some: Gabriel (1, 8 Gos, months+ Some: months+ Some: Gabriel (1, 8 Gos, months+ Some: Gabriel (1, 6 Gos, months+ Some: Gabriel (1, 6 Gos, months+ Some: Gabriel (1, 16 Go	Offshere, Ikar - Goldel, 4-Aga - Goldel, 4-Aga - Court 550 ar Court 550 ar Court 550 ar Court 250 ar Court 25	89% (AOTig855tam)           20% (Hommont) +           N(λ, *)           -60 m +150% (offbarn) +           -60 m +150% (offbarn) +           -60 m +150% (offbarn) +           N(λ, *)	0.5%cm2-basten (>4698m) 5%c (AOT((985m)) + 1%c (AOT((985m)) + 1%c (AOT((985m)) + -66 to +150% + -66 to +1	0.2593/m2/2001an (>6406ary) 39% (ADT)(2863ary) = 10% (ADT)(2863ary) = 30% = 30% = -55 to +10% (officient), = 50 to +10% = -59 to +10% = (5400 - 20% - 50% (status), 25% (status
0 6 8 8 0 7 9 8 8 1 1	Temperature Temperature Application distribution Souther properties	ndance (incl. cload detection): Atmospheric correction relations and an experiment relation and an experiment Explore access of the experiment Second State of the experiment State of the state of the state State of the state of the state of the state State of the state of the state of the state State of the state of the state of the state State of the state of the state of the state State of the state of t	Standard Standard Research Standard Standard Research Research Research Research Research Research Research Research Research Research Research Research Research Research	Α τ Α τ Β τ Α τ Α τ Α τ Α τ Α τ Α τ Α τ Α	Disytime + Disytime +	month/s=" Source: Calculat (1, 3 Kays, month/s=" Source: Calculat (1, 3 Kays, month/s=" Source: Calculat (1, 3 Kays, Source: Calculat (1, 3 Kays, Source: Calculat (1, 3 Kays, Source: Calculat (1, 5 Kays, Source: Calculat (1, 8 Kays, Source: Calculat (1, 8 Kays, source):=" Source: Calculat (1, 8 Kays, month/s=" Source: Calculat (1, 6 Kays, month/s=" Source: Calculat (1, 6 Kays, Marce: Calc	Officient: Bear + Goldet: 4-Aear + Goldet: 4-Aear + Coast: 500m + Coast: 250m km/mm Other: Same as above- Other: Same as above- Other: Same as above- Coast: 250m + Other: Same as above- Coast: 250m + Coast: 250m	89% (AOTigi551am) - 20% (IGammont) + NA.* -60 to +150% (offbare) + -60 to +150% (offbare) + -60 to +150% (offbare) + NA.* 0.12% (offbare) + NA.* NA.* NA.* NA.* NA.* NA.* NA.* NA.* NA.* NA.* NA.*	0.590m2-bestere (>6098m) 5975-6.6071(0.865mm) -+ 1375-(0.20176).985mm) ++ NA ++ 681 to +15575 ++ 681 to +15575 ++ 681 to +15575 ++ NA ++ 681 to +15575 ++ NA ++ 681 to +15575 ++ NA ++	0.2590/m2/antian (>4600erg) 39% (AOT)g865erg) = 10% ((00211094)) -30% - -35 for -10% (offiliere), -3 to +100% (cont) = -59 to +100% - (cont) = -59 to +100% - cont - -59 to +100% - -50 to +100% -

Table 1: GCOM-C1 / SGLI Products

Common notes:

\*1. Heritage levels from ADEOS-II/GLI study are shown by A-C; A: high heritage, B: Remaining issues, C: new or many issues remaining to be resolved

\*2. The "release threshold" is minimum levels for the first data release at one year from launch. The "standard" and "research" accuracies correspond to full and extra success criteria of the mission. Accuracies are basically shown by RMSE.